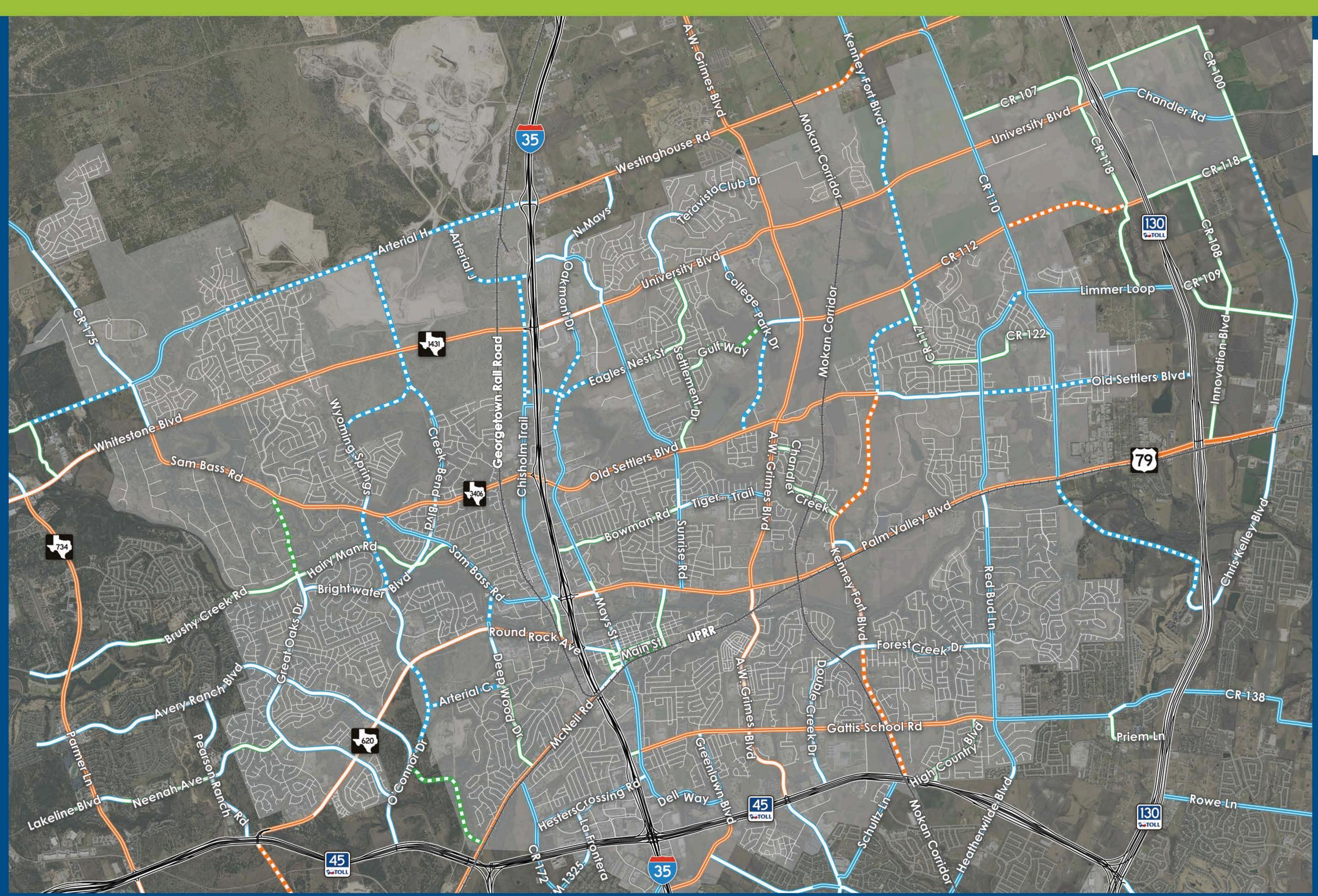
Welcome **North Red Bud Lane Improvement Project Public Open House** July 21, 2020 from 5 – 8 p.m.



Virtual Open House Materials and opportunities for comment will be available online from July 21 – August 10, 2020







Ultimate Roadway Network



Transportation Master Plan

www.roundrocktexas.gov/planupdate

LEGEND

Freeway Facility
6 Lane Facility
Existing
Enhanced
Proposed
4 Lane Facility
Existing
Enhanced
Proposed
2 Lane Facility
==== Existing
Proposed
MoKan Corridor
→ To be developed
by others
City Features
Extraterritorial
Jurisdiction (ETJ)



This Thoroughfare Master Plan depicts existing roadways, proposed enhancements to existing roadways, and proposed roadways.

Final alignments of proposed roadways will be determined in cooperation with Williamson County and its Long Range Transportation Plan, and the subdivision platting process.



810 Hesters Crossing Rd., #120 Round Rock, TX 78681 512-904-3700 | www.hdrinc.com

Project Overview

Project Limits

The project is approximately 1.4 miles along Red Bud Lane from US 79 to CR 117

Purpose

This project will provide additional capacity to better accommodate current and future traffic needs and will provide pedestrian and bicycle facilities.

Project Timeline

- Preliminary design: Fall/Winter 2019
- Final design complete: 2021
- Construction: Estimated to begin in 2022

Project Funding

City funding is currently available, and a combination of city, state and federal funding may be used for construction.









Existing Conditions

The current road configuration is two lanes and a continuous left turn lane. Most of the road lacks sidewalks, and stormwater currently drains into roadside ditches.

- and commercial developments continue to expand in nearby areas.

Project Area 2002





This area, as with most of Round Rock, has experienced continuous growth over the last 20 years and subdivisions

The shaded orange areas below show where growth has occurred. Traffic has also increased with this growth.

Project Area 2008








Project Area 2018



Traffic Volumes

Traffic counts show volumes of traffic at intersections and most frequent turn movements.









CoRR Traffic Counts, November 2019



Design Considerations

- Providing additional capacity
- Improving turning movements
- Coordinating with Old Settlers Blvd. improvements
- Providing bicycle and pedestrian facilities
- Minimizing right-of-way needs
- Evaluating potential impacts to resources such as:



Biological



- Several factors have been considered during the design of the improvements including:



Water



Archeological & Historic

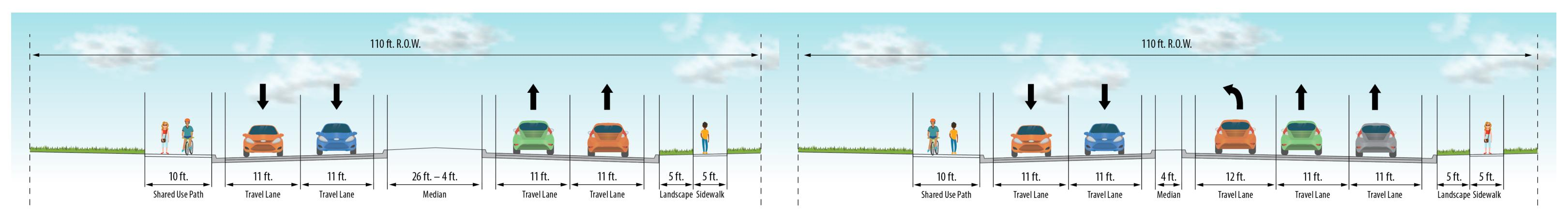


Community



Proposed Improvements

- Widen roadway to four lanes with a center median
- Provide protected left turns at high volume intersections
- Construct a closed storm drain with curbs and gutters
- Construct a shared-use path for pedestrians and bicycles on the west side of Red Bud Lane
- Construct continuous sidewalks on the east side of Red Bud Lane
- Install continuous street lighting



4-Lane Divided with Median

Roadway Configurations

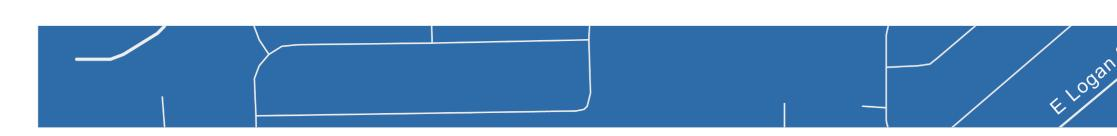
4-Lane Divided with Left Turn Lane



Design Updates & Refinements

A public meeting was held in January 2020 where preliminary improvements were shared. Since the public meeting, design refinements have been made, including:

- Right turn lane from CR 122 to northbound Red Bud Ln.
- Extended right turn lane from northbound Red Bud Ln. to northern Walmart driveway
- Northbound lanes at the US 79 intersection have been shifted slightly to better align with the existing northbound lanes south of US 79









Comments & Questions

North Red Bud Lane Project Mail: c/o CD&P PO Box 5459 Austin, TX 78763

Email: <u>abrom@cdandp.com</u>

Please share your comments by August 10, 2020.

Website: www.tinyurl.com/redbudnorth Project Manager: Dawn Scheel, (512) 218-6603

Online Comments: Submit a comment form or leave a comment on the design schematic



