Project Overview

Project Limits

Chisholm Trail Road from Sam Bass Road to RM 620

Project Timeline

2022-2024: Design and community

outreach

Early 2025: Construction anticipated

to begin

Project Funding

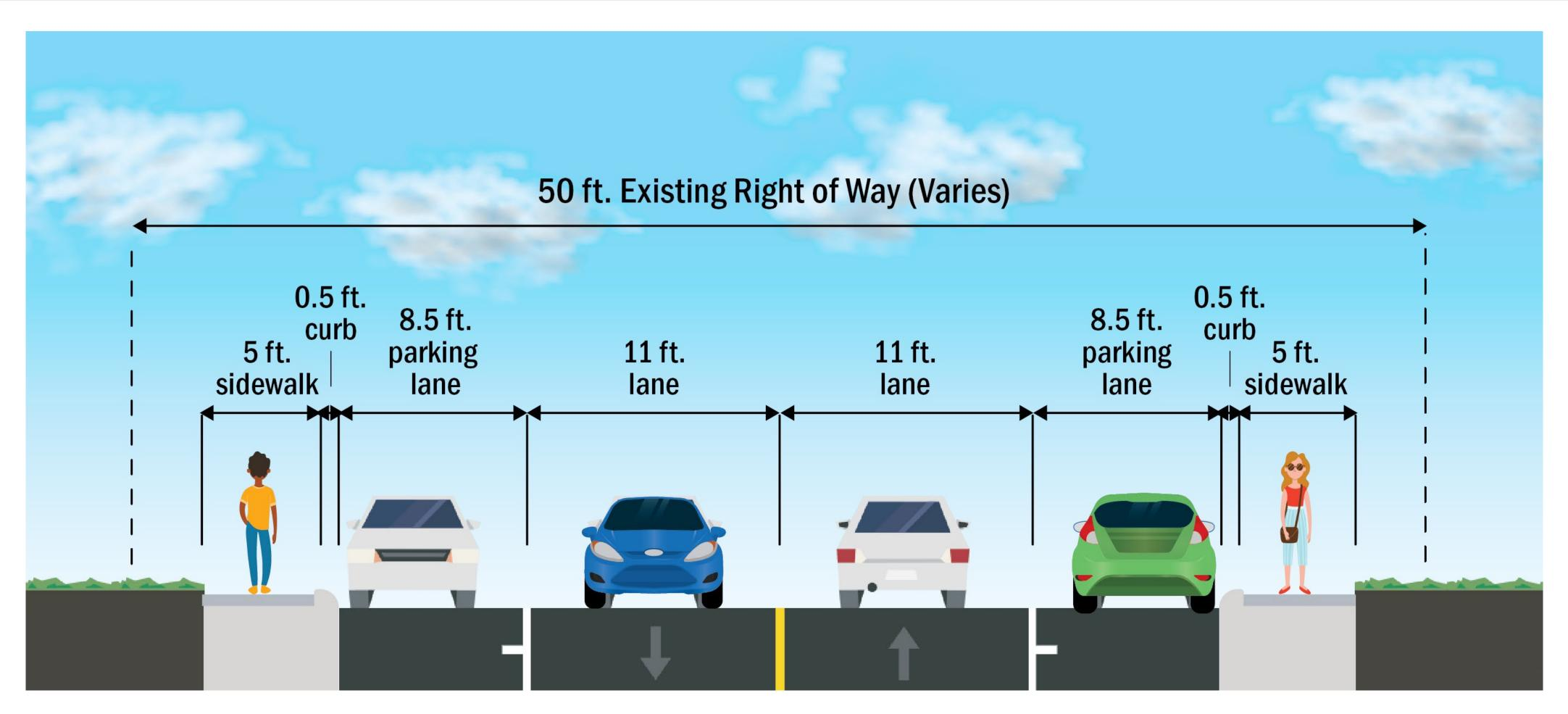
The City of Round Rock is funding design and construction.






Chisholm Trail South Improvements

Typical
Configuration
Diagram



Typical
Configuration
Rendering





Chisholm Trail South Improvements

Improvements to Chisholm Trail Road will include:

- Full depth pavement reconstruction from Sam Bass Road to Sunset Drive
- Constructing a storm drain with curb inlets from Sam Bass Road to Sunset Drive
- Upgrading the waterline between Sam Bass Road and Sunset Drive
- Widening sidewalks to comply with ADA requirements
- Updating parallel parking between Sam Bass Road and Sunset Drive
- Adding a left-turn lane at Sunset Drive
- Resurfacing pavement from Brushy Creek to RM 620
- Installing decorative lighting



Detour Information -Sam Bass Rd. to Poker Alley

- Chisholm Trail will be reduced to one northbound lane between Sam Bass Rd. and Poker Alley, and a detour will be available for southbound traffic
- Properties will be asked to utilize
 Galloping Road or the I-35 Frontage
 Road for alternative access. Access
 will remain for properties with a
 single access point throughout
 construction.





Detour Information - Poker Alley to Emmanuel St.

- Chisholm Trail will be reduced to one northbound lane between Poker Alley and Emmanuel St., and a detour will be available for southbound traffic
- Properties will be asked to utilize
 Galloping Road or the I-35 Frontage
 Road for alternative access. Access
 will remain for properties with a
 single access point throughout
 construction.





Detour Information - Emmanuel St. to Sunset Dr.

- Chisholm Trail will be reduced to one northbound lane between Emmanuel St. and Sunset Dr., and a detour will be available for southbound traffic
- Properties will be asked to utilize
 Galloping Road or the I-35 Frontage
 Road for alternative access. Access
 will remain for properties with a
 single access point throughout
 construction.





Detour Information - Chisholm Trail at Sunset Dr.

- Chisholm Trail will be reduced to one northbound lane at Sunset Dr., and a detour will be available for southbound traffic
- Properties will be asked to utilize the I-35 Frontage Road and RM 620 for alternative access. Access will remain for properties with a single access point throughout construction.





Detour Information - Chisholm Trail

- Chisholm Trail south of Brushy Creek will be closed to traffic during daytime working hours and reopened during nonworking hours
- Closures will occur in two segments to reduce traffic disruptions
- Access shall be coordinated and made available for properties with a single access point on Chisholm Trail





Comments or Questions?

For any questions regarding the upcoming Chisholm Trail South Improvements, please reach out to the project team below.

Mail:


Austin, TX 78763

Chisholm Trail South Improvements c/o CD&P PO Box 5459

Email:

kculp@cdandp.com

Project Website:



Project Manager:

Dawn Scheel City of Round Rock (512) 218-6603

